# Maine Salmon Rivers Water Quality Monitoring Progress Report for 2002 Field Season

## By Mark Whiting, Maine DEP

## **I. Introduction:**

## A. River Baseflow Conditions:

In 1999, the Maine Department of Environmental Protection and volunteers from the Salmon Rivers Watershed Councils began a water quality monitoring program in the official salmon rivers. The 1999 and 2000 programs concentrated on river baseflow water chemistry. The river "baseflows" are those conditions when river flows are dominated by groundwater. For our program, baseflow sampling takes place in summer and samples are taken when there were no significant rainfall events (equaling 1.0 inch or more) within the last 7 days. In 2001, Cove Brook was added to the list of official salmon rivers and additional baseflow samples were taken from all the rivers.

Field measurements included pH, dissolved oxygen (DO), and water temperature. In most cases, water samples were collected for lab analysis at the U of Maine George Mitchell Center. Lab analysis consisted of pH, ANC, specific conductance, major cations (Ca, Na, K, and Mg), major anions (SO4, Cl, NO3), total P, total and dissolved Al, and dissolved organic matter (DOC). For samples with pH < 6.0, aluminum was speciated into organic and exchangeable fractions.

The baseflow monitoring program found that the summer water quality of the salmon rivers is generally very good, although some non-point source pollution (NPS) problems were identified in all the rivers. The pH and alkalinity (or Acid Neutralizing Capacity, ANC) were moderate (pH range 5.72-8.23, ANC range 25-2,350 ueq/L) and within ranges that are known to be healthy for Atlantic salmon and other aquatic life. There was no evidence of chronic acidification or extreme nutrient or organic loading. The Sheepscot River was identified as the river most affected by land-based human activities. The downeast rivers were identified as the most sensitive to acidic episodes during high flow events.

## **B.** Stormwater Conditions:

Beginning in the 2001 field season, the rivers were systematically sampled during high flow events (after major rainfall events of 1.0 inch of rain or more, or during significant melt events that affect flood stage). Some summer baseflow samples were also taken from a reduced number of sites. For high flow events with obvious water cloudiness, lab analysis was expanded to include turbidity and total suspended solids (TSS). The results from last year's work show that pH and ANC remained moderate at most samples sites even during high flow periods. The exceptions were Rocky Brook, a tributary of the East Machias (pH = 5.72, exchangeable Al = 96

ug/L, for a baseflow sample taken on July 17) and Venture Brook, a tributary to the Dennys River (pH ranged 5.76-5.96 and exchangeable Al ranged 61-107 ug/L for six sites sampled on November 8 during high flows). However, the 2001 field season was not representative of normal stormwater or spring melt conditions. Meteorological data from 2001 show that it was the driest year on record (Bangor Daily News, 200]).

## II. 2002 Sample Plan:

For the 2002 field season, water quality monitoring concentrated on better characterizations of stormwater and snow melt events. Particular attention was given to looking for acid ram events in the downeast river mainstems (the Narraguagus R, Pleasant R, Machias R, East Machias R, and Dennys R) or turbidity and other NPS pollution issues in the central Maine rivers (Sheepscot R, Ducktrap R, and Cove Brook).

Since the water quality of rivers is the sum of the contributions of its tributary watersheds, individual tributaries can be thought of as having a "role." For instance, some tributaries may be sources of cold water in the summer time, some may be acidic, while others may be significant sources of ANC. A second goal of the 2002 field season was to profile the water quality of some tributaries. We planned to investigate a few tributaries each year until all the important tributaries had high flow and baseflow profiles. Since river access is difficult during wet and icy conditions the number of tributaries that were sampled were determined by our financial and personnel resources. The tributaries that were sampled in 2002 are:

Baker Brook (in the Cove Brook drainage),

Palermo Brook, Hewett Brook, Griffin Brook, Dearborn Brook, Choat Brook, Meadow Brook, Wingood Brook, and Branch Brook (Sheepscot R),

East Little River and Western Little River (Pleasant R),

Baker Brook, Sinclair Brook, Bobcat Brook, Humpback Brook, Gould Brook, Barrel Brook, and West Branch of the mainstem (Narraguagus R),

Pork Brook (W Branch of the Narraguagus R),

Bear Brook, Joe Hill Brook, Sam Hill Brook, Honeymoon Brook, Dead Stream - Boles Lake, and Dead Stream - First Lake (Old Stream in the Machias R drainage),

Holmes Brook, Big Springy Brook, New Stream, Joe Meadow Brook, Pembroke Stream, and Lanpher Brook (Machias R),

Rocky Brook and Beaverdam Brook (E Machias R),

and Venture Brook (Dennys R).

Most of these streams are small first- or second-order streams- Headwater streams are thought to be the most sensitive to acid rain events and to NPS pollution inputs. Often problems are first identified in smaller streams.

In Maine, the highest flood stages typically occur in February and March, and may continue into April and sometimes into May. Lower rainfall and vastly increased evapotransporation makes summer a low flow period (except for thunderstorms and hurricanes). Another high flow period takes place in the fall. Except for fall hurricanes, the fall storm events typically have lower flows than in the spring. Spring runoff events are typically greatest during rain-on-melting-snow events. Several of these occurred in the spring of 2002. In spite of the continuing drought, spring and fall river stages were normal for most of Maine (Figure 1).

Access in the springtime was especially difficult in the downeast area where year-around roads are few and widely spaced. River mainstems were sampled from major road crossings (especially from the US Route 1 and Route 1A, and from Route 9 on the downeast nvers). In order to conserve financial resources, field measurements of pH were taken on the downeast rivers in the spring in order to screen them for additional analysis. Often if field measurements on river mainstems were above pH 6.0 or "close to pH 6.0" (i.e. pH 5.8 or greater) no samples were taken for lab analysis. Since we wanted chemical profiles of tributaries, water samples from tributaries were always passed on to the U of Maine for lab analysis regardless of field pH. For comparison purposes, lab samples were also collected from nearby river mainstems on days when tributaries were sampled.

Lab analysis included the same parameters as for previous years, plus fluoride, which is known to interact with forms of aluminum. As before, stormwater and meltwater high flow events in the spring were analyzed for turbidity and total suspended solids (TSS) whenever there was obvious cloudiness in the water.

Some baseflow and fall stormwater samples were planned for 2002. Because of the strong runoff season in the spring, our financial resources were exhausted by mid-April. No lab samples were collected in the summer. Only two samples (one from Tunk Stream and one from the Pleasant River) were taken during the fall.

Summer and fall chemical profiling was limited to field data (pH, DO and temperature) and to the deployments of automated environmental probes ("data sondes"). Six Yellow Springs Instruments (YSI) data sondes were deployed during the summer and fall of 2002. Two were deployed in the Sheepscot River. Four sondes were deployed downeast. These units were placed in tributaries of the Machias River (Old Stream, Big Springy Brook, and Sam Hill Brook) and in Venture Brook (a tributary of the Dennys River).

#### **III. Results for 2002:**

#### A. River Mainstems:

Data for stream flows from the USGS website show that although the drought continued in 2002 (Bangor Daily News, 2002), the spring and fall rain totals and river stages were essentially normal in most of the state (Figure 1). Natural organic acids (DOC) are abundant in all of the salmon rivers (Table 1). These natural acids come from the decomposition of organic matter in soils and wetlands. According to the classification system of Kahl et al (1989), all of Maine's salmon rivers would be classified as having "moderate" DOC levels. This is true even during spring high flows when many chemical species are relatively diluted. According to this classification system, surface waters with DOC values less than 5 mg/L are "low DOC", 5-30 mg/L are "moderate," and over 30 mg/L are "high" DOC systems. DOC is important because it is a natural source of acidity in Maine surface waters, and because it binds with heavy metals such as aluminum and mercury. Aquatic organisms do not generally take up toxic metals when they are bound in this organic form. Tunk Stream, which is not an official salmon river, had the lowest DOC content in this year's stormwater samples (2.11-8.64 mg/L).

For most of the salmon rivers, turbidity and TSS were very low in 2002. The exceptions are the Sheepscot, Cove Brook, and one early sample from the Narraguagus (Table 1). The turbidity values observed in the Sheepscot and Narraguagus Rivers (turbidity range 0-17 NTU and TSS range 0-39 mg/L) will cause short-term reductions in feeding rates for salmon parr (Newcombe & Jensen, 1996). The highest turbidities were found in Cove Brook (turbidity range 3.7-30 NTU and TSS range 3-76 mg/L) will likewise interfere with feeding success. The very highest TSS values can lead to mild gill irritation and respiratory stress for 24-hour exposures. This can become a moderate stress if the conditions last for more than 24 hours. Unlike last year when high turbidity lasted for 6 weeks in Cove Brook, muddy runoff in 2002 was associated with individual rainstorms or melt events. In general, the bottom of Cove Brook was visible again within 48 hours after a passing storm. When no turbidity or TSS data is given for a given sample, the reader should assume there was no obvious cloudiness in the water and that no sample was taken.

Total and dissolved aluminum were abundant in stormwater events on the all of the salmon rivers. This is a natural consequence of our acidic soils. High aluminum content is expected of stormwater since high flows suspend fine particles. Unlike last year when moderate pH and positive ANC's kept aluminum bound in organic forms, pH values below 6.0 and some zero or negative ANC's led to relatively high exchangeable Al (range 0-106 ug/L). Any exchangeable Al is a concern. Values above 5 ug/L become increasingly toxic to fish (Brocksen et al, 1992). Aluminum toxicity is a complex interaction of pH, the exchangeable Al concentration, and the Ca concentration (Baker & Christensen, 1991).

In contrast to 2001, this year's field season detected significant episodic acidification events in the downeast salmon rivers. These events affected many tributaries and even some river mainstems (Table 1). For much of the spring field season, field pH measurements taken from along Route 9 showed that the river mainstems and largest tributaries (the Narraguagus, Mopang Stream, Machias R, and Old Stream) remained above pH 5.8 most of the time. Field and lab

measurements showed acidic episodes occurred primarily in three river mainstems, namely Tunk Stream (sampled at Rt. 182), the Pleasant River (at Columbia Falls), and the Narraguagus River (sampled in Cherryfield or Rt. 9) (Figures 2-4). The acidic episodes lasted throughout the sample period (from the middle of February to the middle of April). Tunk Stream experienced the most extreme pH values, but the Pleasant River was more acidic over more consecutive samples. The Narraguagus River experienced more moderate acidification. However, lab analysis shows that even the relatively moderate pH values may have significant exchangeable Al present (e.g., the Narraguagus R at Route 9 on March 5, pH = 5.74 with exchangeable Al = 25 ug/L and last year's sample from Rocky Brook pH = 5.72 with exchangeable Al = 96 ug/L). A single low pH value was found in the mainstem of the Machias R (pH = 5.44 at Holmes Falls on April 4 with 18 ug/L exchangeable Al).

Tunk Stream and Pleasant River experienced additional acidic episodes in the fall. Since our financial resources were exhausted, we have no details on the extreme values or how long they lasted. However, lows of pH 4.7 and 5.2 were measured on Tunk Stream and the Pleasant, respectively. Fish kills were observed on Tunk Stream, on October 17 and again on November 20. Both events followed large rainstorms (0.6 inches of rain on October 14 and another 1.0 inches on October 17, then 3.1 inches of rain and melting snow on November 17 and 18 based on precipitation measured in Machias). Fish kills were not observed on the nearby Pleasant or Narraguagus Rivers during these storms. The Narraguagus R had a pH of 6.0. Both fish kills were young-of-the-year alewives that were emigrating from Tunk Stream to the estuary. Fish pathology reports from both kills were provided by the state Dept of Inland Fisheries and Wildlife pathologist Russell Danner (see Appendix). The cause of death was asphyxiation and is consistent with acid rain toxicity. Eroded, deformed, and bleeding gills were observed in both cases. Due to the use of an alcohol preservative, no bacterial and viral screening was done on the first kill. Analysis of the second kill found no bacterial or viral agents.

## **B.** Tributary Profiles:

Seasonal acidic episodes and sometimes significant exchangeable Al were observed in many tributaries. These included: East Little River and West Little River (Pleasant R), Big Springy Brook, New Stream, Pembroke Stream (Machias), Bear Brook, Honeymoon Brook, Dead Stream - First Lake, and Dead Stream - Boles Lake (Old Stream), and Rocky Brook (E Machias). The lowest observed pH values were pH 4.6 (observed in Rocky Brook (E Machias) West Little River (Pleasant) and Big Springy Brook (Machias). Some tributaries are sources of non-point source pollution (NPS) inputs. The influence of NPS inputs are most obvious in Cove Brook and the Sheepscot R. Discussions of individual rivers follows.

1. Cove Brook:

Baker Brook is the single most important tributary on Cove Brook. Cove and Baker Brooks both experienced significant muddiness during high flow events. In contrast to last year, the worst turbidity was short-lived. While the worst turbidity lasted for 2 months last year, in 2002 the stream bottom was visible within 48 hours after a storm. Cove Brook and its largest tributary are similar in their high pH, ANC, high Ca, moderate DOC, seasonal turbidity and TSS, and other parameters.

#### 2. Sheepscot R:

Sampling on the Sheepscot R concentrated on tributaries of the West Branch. Due to NPS pollution issues, especially seasonal turbidity, high bacteria concentrations, and many low summer DO events, the DEP has identified the West Branch as needing a total maximum daily load (TMDL) analysis under the Clean Water Act. Our tributary profiles will assist in those TMDL determinations.

All of the sampled tributaries of the West Branch had noticeable seasonal turbidity. Griffin, Hewett, and Choat Brooks were more turbid than the others. Surprisingly, the main branch of the Sheepscot and the West Branch were more turbid than any of the sampled tributaries. This may represent resuspension of sediments already in the system. The Sheepscot River Watershed Coalition has many years of experience with NPS pollution mitigation projects. Our data set does not have a long enough history to evaluate the success of these projects. However, it is reasonable to conclude they have had a positive effect on water quality. All of the sampled tributaries of the Sheepscot have relatively high pH and ANC. These values are generally comparable to the river mainstem. Branch and Meadow Brooks have higher pH, ANC and Ca than the other tributaries. Palermo Brook has lowest DOC.

Unfortunately, no data was recovered from the two data sonde deployments in the Sheepscot watershed. These deployments failed due to operator error (the sondes did not begin logging).

#### 3. Pleasant R:

Both the East and Western Little Rivers have seasonal low pH (range 4.60-5.18), low or negative ANC, and exchangeable Al (12-38 ug/L). On the single sample date (February 28), the chemistry of the river mainstem was found to be less extreme than these two important tributaries. Thus, the East and Western Little Rivers are sources of relatively soft and acidic water. Western Little R has more DOC than the mainstem (18.8 mg/L as opposed to 14.4 mg/L in the mainstem).

#### 4. Narraguagus R:

Baker Brook, Sinclair Brook, Bobcat Brook, Humpback Brook, Gould Brook, Barrel Brook, the West Branch of the mainstem, and Pork Brook on the West Branch of the Narraguagus River experienced spring-time acidic episodes. Pork Brook experienced the lowest pH (5 .17) and had the highest exchangeable Al (33 ug/L). Pork Brook used to be known for its productive trout fishery (Ron Brokaw), but has now been greatly affected by beaver activity. Baker Brook had the highest DOC (12.8 mg/L).

#### 5. Machias R:

All of the sampled tributaries of the Machias River and Old Stream experienced seasonal low pH and relatively high exchangeable Al, except for Lanpher Brook. Pembroke Stream and Big Springy Brook have good trout habitat (Ron Brokaw, Nate Pennell, personal communications). Big Springy Brook used to have Atlantic salmon spawning near the confluence with the Machias River (Nate Pennell, personal communication). Both streams have seasonally very low pH, low or negative ANC, high DOC, and low Ca. Dead Stream - First Lake and Dead Stream - Boles Lake have high DOC but are not as acidic during high flow events. All of these streams except Lanpher Brook have exchangeable Al (range 15-68 ug/L). The impact of acidic tributaries on the larger streams is obvious (note the pH = 5.4 and exchangeable Al of 18 ug/L on the Machias R at Holmes Falls on April 4 and pH = 5.8 and exchangeable Al of 7 ug/L on Old Stream at the 83-000 logging road bridge also April 4). In contrast, Lanpher Brook is a source of ANC, base cations, and helps support higher pH on the mainstem.

Figures 5-7 present data sonde recordings for Old Stream, Big Springy Brook and Sam Hill Brook for this summer and fall. These recordings have not yet been corrected for periods when the units were removed from the water for calibration or for data that was lost due to low flows or battery failures. Old Stream (Figure 5) maintained circumneutral pH values throughout the summer. The cyclic nature of diurnal pH variation is obvious in the summer, but is lost as the season progresses and water temperature drops. This is due to the effect of cold water on photosynthesis and respiration in the fall. The pH of Old Stream dropped to about 5.8 in the fall with the return of October rains. In grab samples from this spring, Old Stream had significant exchangeable Al (7 & 33 ug/L on two different days) at pH 5.8. The longer scale pH fluctuations (weekly and monthly variations) have an inverse relationship with water depth (and flows). Water temperatures peaked in July and August. There are several summer heat events where even the nighttime temperatures were above 20 degrees C for a few consecutive days. This is a significant heat stress for salmon. The DO calibration lasted for only a day or so in June and July, but lasted for several weeks in August and September. This is probably due to variations in the quality of the DO probe membranes. The DO drifting lower each consecutive day and then to zero, but showing high DO values again on a calibration day is instrument error. It is not actual environmental data.

Big Springy Brook (Figure 6) is one of the most acidic bodies of water observed in our study. A single grab sample from April 4 had a pH of 4.6 and exchangeable Al of 56 ug/L. The sonde recording shows that low pH (pH < 5.5) continued into June. If this acidic episode began in mid February (like it did for Tunk Stream and the Pleasant), then acidic conditions lasted four months in spring 2002. Later this summer, the pH varied between 6.0 and 6.5 during baseflow conditions. Then with the return of fall rains, the pH plummeted to pH 4.2. The pH stayed below pH 5.5 for another 6 weeks in the fall. It is surprising that the fall pH is just as extreme as was observed in the spring in spite of the flows being lower in the fall. Big Springy Brook used to be known to local sport fishermen for its trout and salmon (Nate Pennell and Ron Brokaw, personal communications). Big Springy Brook maintained fairly moderate temperatures even in the heat of the summer and during low flow conditions.

Sam Hill Brook (Figure 7) is a source of cold water and moderate pH. The pH ranged mostly 6.0 to 7.0. The strong diurnal fluctuation in pH is unusual and suggests that the water chemistry is greatly influenced by daily cycles in metabolic processes (photosynthesis and respiration) and by evapotranspiration. As happened with the other sonde deployments, the performance of the DO probe is disappointing. However, in early September DO appears to go to zero at night. If this is real, then it might be due to the low flows during this period (August 2002

experienced the lowest recorded rainfall ever for this month in Maine). Potential nighttime DO depletion during summer low flows should be field checked during the 2003 field season.

## IV. Discussion:

The toxicity of low pH events depends on the magnitude of the pH drop, the length of exposure, and the chemical interactions between Al, Ca, DOC, and F. While most of the river mainstems and larger tributaries maintained pH values close to 6.0 or above, examples cited above show that exchangeable Al (0-96 ug/L) can be associated with moderate pH (5.7-6.0). Moderate acidification episodes lasting at least 2 months were observed in Tunk Stream, Pleasant R and the Narraguagus R with additional and shorter-term events this fall in Tunk Stream and the Pleasant. Short-term acidification events were observed in the spring in the Machias R and Old Stream.

As expected, tributaries are more strongly affected than larger streams and rivers. Of the tributaries profiled this spring. 12 out of 13 tributaries to the Machias R, and 4 out of 8 on the Narraguagus R have seasonally acidic conditions below pH 5.8. Extreme acidification episodes lasted possibly four months this spring in Big Springy Brook with an additional 6 weeks of even lower pH in the fall. The sonde data from Big Springy Brook is the only time series that we currently have from acid sensitive tributaries in the downeast rivers. More time series are clearly needed. If other tributaries experienced acidic episodes that lasted for months this spring and then for several weeks this fall, then the combination of low pH, medium-to-high exchangeable Al, and low Ca would be a significant challenge for salmon and other fish.

In a review of the available literature, Baker & Christensen (1991) suggest that the presence or absence of fish may not be determined by the average or median conditions, but by the extreme conditions that occur during critical life stages. Often population extinctions occur due to recruitment failures, not from outright fish kills. For salmon, the most sensitive life stages are the newly fertilized eggs in the fall and the new hatchlings, up to the eye-up stage, in the springtime (Brocksen et al., 1992). In a review of the available literature, Baker and Christensen (1991) list threshold pH values for salmon embryos (5.5) and for fry (5.4-5.5). These thresholds are exceeded in Tunk Stream, the Pleasant R, and for many tributaries. Spring and fall are the time of year where acidic events have been observed in the downeast rivers and the timing coincides with salmon spawning and fry emergence.

It is surprising that Venture Brook had a small acidification event in the fall of 2001, the driest year on record. The fall acidification event in Big Spring Brook seems disproportionate to the 2002 fall flows. In Nova Scotia, acidic episodes occur primarily in the spring and fall, but can occur any time of year (Clair et al, 2001). Pine Martin Brook (the smallest brook studied) only had acidic events in the fall. The authors hypothesized this might have something to do with the large amount of wetlands (30%) in the watershed. Soil acidity was thought to contribute significantly to the acidic episodes in the fall. McEvoy (1989) suggests that in New England seasonal low pH and high Al and DOC occur as water is forced to flow through shallow acidic soil horizons during spring thaw and again in the fall as soils become saturated by fall rains. The limited data that we have from fall, suggest that fall acid events may be more common and more

severe than the runoff volume alone might suggest.

Aluminum is most toxic when it occurs as free inorganic monomeric Al, which is measured in laboratory conditions as "exchangeable Al." The highest exchangeable Al values are found in Tunk Stream, Bear Brook, Big Springy Brook, Pembroke Stream (in the Machias drainage), and Rocky Brook (E Machias R). Values for exchangeable Al ranged 4-106 ug/L. Exposure of salmon smolts held for 5-16 days at pH 5.47 with 96 ug/L exchangeable Al showed osmotic stress (Magee et al, 2001) and difficulty smolting successfully. In laboratory experiments with Atlantic salmon smolts exposed to different pH and Al levels, with Ca ranging 0.72-1.33 mg/L, Kroglund & Staurnes (1999) report that no mortalities occurred when pH > 5.8 and exchangeable Al is 15-20 ug/L or less. Mortalities were observed in all groups with pH < 5.8, and exchangeable Al 30-90 ug/L. These are ranges that have been observed in the downeast rivers.

Calcium levels are very important in ameliorating toxic conditions below pH 6.0. At lower pH values, the threshold for calcium to support whole-body electrolytes was 2.8 mg/L (Wood et al, 1990). Calcium concentrations above this level and especially above 4.0 mg/L are effective in counteracting Al toxicity (Brocksen et al, 1992). Our downeast rivers are generally too dilute to offer this protection (Ca range 0.87-3.19 mg/L in high flows).

DOC values above 5 mg/L help ameliorate Al toxicity by binding Al in an organic complex. Fortunately, moderate DOC levels are almost universal in the salmon rivers. The lowest DOC values were observed in Tunk Stream. This may be significant. Increases in water clarity with acid rain inputs have been observed in field surveys and whole-lake experimental manipulations (Baker & Christensen, 1991). Tunk Stream has the lowest ANC and is the most sensitive to additional acid inputs. Although Tunk Stream is not one of the official salmon rivers, Tunk Stream has supported salmon as recently as the early 1980's. If Tunk Stream is becoming clearer (if DOC declining) then it may be a sign that the watershed is becoming more acidic.

Fluoride levels are low in our rivers, and are generally essentially zero. Except for rare circumstances, fluoride may not play an important role in Al toxicity in our rivers.

Our findings are comparable to those of Haines & Akielaszek (1984) where they surveyed these same Maine salmon rivers in the early 1980's. They found that pH depressions below pH 6 were occurring rarely in river mainstems, but may sometimes dip into the low 5's (pH 5.3 was observed in the Machias R). Likewise in the early 1980's smaller streams, especially first- and second-order streams were observed with seasonal pH values as low as 4.7 during spring melt/runoff periods. Our data shows there has been no improvements in the last 20 years.

According to Newcomb & Jensen (1996), the moderate turbidity and TSS values experienced in 2002 in the Maine salmon rivers are mildly stressful for Atlantic salmon fry and parr as long as the exposure lasts no more than 48 hours. The effect is primarily on feeding with some mild gill irritation for TSS values around 20 mg/L. The highest TSS values (around 80 mg/L) are a moderate stress as long as the conditions last no more than 48 hours. When moderate turbidities (TSS range 20-80 mg/L) last for days and weeks, as they did in 2001 in Cove Brook, the cumulative feeding and respiratory stresses have a major physiological impact and the transported sediments can result in loss of habitat (Newcombe & Jensen, 1996).

# V. Plans for 2003:

A. More Stormwater Sampling: The plans for 2003 depend on the availability of funds. While baseflow conditions have a fairly stable and predictable water chemistry, stormwater is extremely variable. Variation occurs within an individual storm, from one storm to another, and from one year to the next. Since the water quality problems are mostly high flow issues, more sampling of high runoff events is planned in 2003. More time series are needed to evaluate the magnitude and duration of problem conditions. The data sondes will be moved to new tributaries this spring.

**B.** More Sampling in the Fall: Some acidic events clearly take place in the fall and may be disproportionate compared to flow data. Time series data must include the fall in order to document pH extremes and duration.

C. Complete Tributary Profiles: The tributaries sampled in the spring of 2002 should be sampled during the summer baseflow period. It is useful to characterize both the average summer day-to-day conditions (baseflow) to the seasonal extremes (mostly spring and fall storm flows). Some critical life stages for salmon occur in the different conditions and some authors have hypothesized that the loss of a species often comes from failure at only one point in the life cycle.

One of the most important contributions tributaries make to river mainstems is water volume. Mopang Stream and Old Stream have flow gauges, but other tributaries do not. It would be helpful to have flow data from as many tributaries as possible. Relative flows could be easily compared by taking flow measurements during stable baseflow conditions.

**D.** More Emphasis on the Pleasant R: The Pleasant R has some of the most extreme pH values noticed in the mainstem of an official salmon river. In addition, the low pH events lasted for 2 months this spring, with additional shorter-term events in the fall. We need better time series and more information on tributaries.

Some potential new tributaries on the Pleasant R include: Taylor Brook, Colonel Brook, Bog Brook, Gosha Brook, and additional profiling of East and Western Little Rivers.

**E.** Take a Closer Look at the East Machias R: This watershed has not had much attention yet Some potential new tributaries for chemical profiling on the E Machias are: Northern Stream, Harmon Brook, Beaverdam Stream, Clifford Stream, Rocky Brook, and Northern and Southern Inlets to Rocky Lake (E Machias R).

**F. Investigate Acid Mitigation Options:** If we can agree that acid rain has been impacting our salmon rivers for more than 20 years, and that the situation is serious enough to be causing losses of fish, and that things are not getting better on their own, then we should be discussing mitigation options.

#### VI. References Cited:

Baker, JP & SW Christensen. 1991. Effects of acidification on biological communities in aquatic ecosystems. In DF Charles (ed.), <u>Acidic Deposition and Aquatic Ecosystems, Regional Case Studies</u>, Springer-Verlag Pub.

Bangor Daily News. 2001. Several rivers in Maine near, at record lows. Bangor Daily News, August 13,2001.

Bangor Daily News. 2002. Drought conditions continue around state, Bangor Daily News, November 29, 2002.

Brocksen, RW, MD Marcus & H Olem. 1992. <u>Practical Guide to Managing Acidic Surface</u> Waters and their Fisheries. Lewis Pub.

Clair, TA, AG Bobba & K Miller. 2001. Yearly changes in the seasonal frequency and duration off short-term acid pulses in some Nova Scotia, Canada streams. Environmental Geology 40 (4-5):582-591.

Haines, TA & JJ Akielaszek. 1984. Effects of acidic precipitation of Atlantic salmon rivers in. New England. US Fish & Wildlife Service Air Pollution and Acid Rain Report #18, FWS/OBS-80/40.18.

Kahl, JS, SA Norton, RK MacRae, TA Haines & RB Davis. 1989. The influence of organic acidity on the chemistry of surface waters in Maine, USA. Water Air & Soil Pollution 46:221-233.

Kroglund, F & M Staurnes. 1999. Water quality requirements of smolting Atlantic salmon (Salmo salar) in limed acid rivers. Canadian J Fisheries and Aquatic Sciences, 56:2078-2086.

Magee, JA, TA Haines, JF Kocik, KF Beland & SD McCormick. 2001. Effects of acidity and aluminum on the physiology and migratory behavior of Atlantic salmon smolts in Maine, USA. Water Air & Soil Pollution 130:881-886.

McAvoy, DC. 1989. Episodic response of aluminum chemistry in an acid-sensitive Massachusetts catchment. Water Resources Research, 25:233-240.

Newcombe, CP & JOT Jensen. 1996. Channel suspended sediments and fisheries: a synthesis for quantitative assessment of risk and impact. North American J Fisheries Management 16 (4): 693-720.

Wood, CM, DG McDonald, CG Ingersoll, DR Mount, OE Johannsson & HL Bergman. 1990. Effects of water acidity, calcium, and aluminum on whole body ions of brook trout (Salvelinus fontinalis) continuously exposed from fertilization to swim-up: a study by instrumental neutron activation analysis. Canadian J Fisheries and Aquatic Science, 47:1593-1603. Table 1. Water chemistry for spring 2002 field season. All lab analysis was done at the U of Maine George Mitchell Center for Environmental and Watershed Research. Samples are mostly stormwater or spring melt water, but a few samples were taken between storms and are labeled "spring baseflow."

barbone         Bounds barbone        Bounds barbone<									12000	172203																	
Image         Image <th< td=""><td>River/Watershed</td><td>Sample Location</td><td>Sample Type, notes</td><td>Date</td><td>dissAl</td><td>AlOrg</td><td>Alx</td><td>Altotal</td><td>Ca</td><td>Ca</td><td>Mg</td><td>Mg</td><td>Na</td><td>Na</td><td>K</td><td>K</td><td>CaCO3 alk</td><td>ANC</td><td>CI</td><td>CI</td><td>NO3 N</td><td>O3 S0</td><td>D4 S4</td><td>04 F</td><td>pH</td><td>DOC</td><td>DOC</td></th<>	River/Watershed	Sample Location	Sample Type, notes	Date	dissAl	AlOrg	Alx	Altotal	Ca	Ca	Mg	Mg	Na	Na	K	K	CaCO3 alk	ANC	CI	CI	NO3 N	O3 S0	D4 S4	04 F	pH	DOC	DOC
bit         bit        bit         bit         bit <td></td> <td></td> <td></td> <td></td> <td></td> <td>10-</td> <td></td> <td>g/L μe</td> <td>eq/L mg/l</td> <td>é contra</td> <td>mg/L</td> <td></td>						10-																	g/L μe	eq/L mg/l	é contra	mg/L	
bit         bit        bit         bit         bit <td></td> <td>0.88</td> <td></td> <td>4.2</td> <td></td> <td>0.61</td> <td>15.60</td> <td>5.15</td> <td>103</td> <td>6.38</td> <td>180</td> <td>1.04 1</td> <td>6.8 4.</td> <td>13 8</td> <td>36 &lt;0.0</td> <td>3 6.56</td> <td>8.29</td> <td>33.16</td>											0.88		4.2		0.61	15.60	5.15	103	6.38	180	1.04 1	6.8 4.	13 8	36 <0.0	3 6.56	8.29	33.16
bit         bit        bit         bit         bit <td></td> <td>4.97</td> <td></td> <td>0.54</td> <td>13.81</td> <td></td> <td>37.9</td> <td>9.57</td> <td>270</td> <td>0.94 1</td> <td>5.1 4.</td> <td>32 9</td> <td>90 &lt;0.0</td> <td>3 5.81</td> <td>7.85</td> <td>31.40</td>													4.97		0.54	13.81		37.9	9.57	270	0.94 1	5.1 4.	32 9	90 <0.0	3 5.81	7.85	31.40
bit bit bit         Bit bit bit         Bit bit bit         Bit bit <td></td> <td></td> <td></td> <td>02/11/2002</td> <td>121</td> <td>81.9</td> <td>39.1</td> <td>199</td> <td>1.38</td> <td>68.86</td> <td>0.56</td> <td>46.09</td> <td>3.43</td> <td>149.21</td> <td>0.63</td> <td>16.12</td> <td>1.59</td> <td>31.8</td> <td>6.74</td> <td>190</td> <td>0.51</td> <td>3.3 3.</td> <td>36 7</td> <td>70 &lt;0.0</td> <td>3 5.93</td> <td>5.56</td> <td>22.24</td>				02/11/2002	121	81.9	39.1	199	1.38	68.86	0.56	46.09	3.43	149.21	0.63	16.12	1.59	31.8	6.74	190	0.51	3.3 3.	36 7	70 <0.0	3 5.93	5.56	22.24
Order       Description       Description      <	Tunk Stream	Route 182 bridge	Rain on melting snow, 2* in Machias	02/11/2002	135	82.9	52.1	164	1.31	65.37	0.54	44.44	3.23	140.51	0.56	14.32	1.58	31.6	6.38	180	0.35	5.7 3.	27 6	58 <0.0	3 5.72	6.83	27.32
Non-barboxUpdate numbersUpdate nu	Tunk Stream	Tunk Lake outlet	Rain on melting snow, 2* in Machias	02/11/2002	24.7	16.5	8.2	29.6	0.97	48.40	0.37	30.45	2.63	114.41	0.33	8.44	0.74	14.7	4.96	140	0.21	3.4 3.	27 6	58 <0.0	8 6.00	2.12	8.48
Biolary Law embrands         Uption number of Markam         Uption Number of	Cove Brook	Route 1A above the bridge	Light rain on snow, 0.7" in Machias	02/20/2002	50.2	na	na	75.8	13.1	653.69	2.37	195.05	7.72	335.82	1.13	28.91	28.75	575	18.79	530	1.72 2	7.8 10	.09 2	10 <0.0	8.02	5.1	20.40
Overliex         Note of Laces in single proces         US2         S        S        S    <	Cove Brook	Back Winterport Road culvert	Light rain on snow, 0.7" in Machias	02/20/2002	52.9	na	na	89.7	11.4	568,86	2.26	186.00	7.06	307.11	1.12	28.65	25.50	510	16.66	470	1.80 2	9.1 9.	13 1	90 <0.0	8 7.97	5.41	21.64
Description         Bit A Materia membra bear         Differemonity over         Differe	Souadabscook Stream	Route 1A above the bridge	Light rain on snow, 0.7" in Machias	02/20/2002	60.1	na	na	209	13.1	653.69	2.76	227.15	11.5	500.25	0.94	24.05	25.80	516	26.94	760	1.23 1	9.8 10	.09 2	10 < 0.0	8 7.97	9.28	37.12
Image: Note of the set of t	Cove Brook	Route 1A above the bridge	Light rain on melting snow	02/27/2002	76.3	na	na	495	8.07	402.69	1.69	139.09	5.72	248.82	1.32	33.77	17.25	345	13.12	370	2.32 3	7.5 7.			8 7 25		
Image and a basic bar	Cove Brook	Back Winterport Road culvert	Light rain on melting snow	02/27/2002	105	na	na	180	6.2	309.38	1.46	120.16	4,72	205.32	0.85				10.63								
Image: Properties         Update an employment         Update an em	Souadabscook Stream	Route 1A above the bridge	-	02/27/2002	86.9	na	na	479	11.5	573 85	24	197 52	113	491 55	1.03	26.35				750					8 7 26		
Image:	Sheepscot R		•		174			691	4 16	207 58																-	
Metaboxis         Metaboxis         Ligit union mone, 12 <sup>6</sup> for 24m         Columboxis         Metaboxis         Me																											
Metaboxic         Upticamones, 15° ré 249         COUNT         F        F        F        F <t< td=""><td></td><td></td><td>-</td><td></td><td></td><td></td><td></td><td></td><td></td><td></td><td></td><td></td><td></td><td></td><td></td><td></td><td></td><td></td><td></td><td></td><td></td><td></td><td></td><td></td><td></td><td></td><td></td></t<>			-																								
Phalmed look         Uptican ensony, 15° tri 24°         COUNT         Count        Count         Count      <			-																								
Pheres         Light and an arrow. 12 for 2 day         20200         25         as         as <td></td> <td></td> <td></td> <td></td> <td></td> <td></td> <td></td> <td></td> <td>1.00</td> <td></td> <td>0101</td> <td></td>									1.00		0101																
Beam         Individie         Light into nume, 124 br 2 m 2 m 4         Output into nume, 124 br 2 m 4         Out			-			na	na							117.89	1.23				5.32	150	1.15 1	8.6 6.	72 1	40 < 0.0	3 6.84	5.28	21.12
Behave         Hundle flow         Uptit non-work - 22 <sup>16</sup> br 2 m d a         Gold 2000         G         No         So         So        So        So        So       So        So				02/28/2002	67.5	na	na	108	4.63	231.04	0.77	63.37	2.65	115.28	1	25.58	6.50	130	5.32	150	1.07 1	7.2 7.	68 1	60 < 0.0	6.85	5.27	21.08
Other Book         Uptic non non-ext 12 <sup>bb 12</sup> day         OUTON         10         n        n         n         n <td></td> <td></td> <td>Light rain on snow, 1.25" for 2 days</td> <td>02/27/2002</td> <td>151</td> <td>na</td> <td>na</td> <td>456</td> <td>5.14</td> <td>256.49</td> <td>0.99</td> <td>81.48</td> <td>2.47</td> <td>107.45</td> <td>1.09</td> <td>27.88</td> <td>7.25</td> <td>145</td> <td>5.32</td> <td>150</td> <td>1.97 3</td> <td>1.8 7.</td> <td>20 1</td> <td>50 &lt;0.0</td> <td>3 6.51</td> <td>6.89</td> <td>27.56</td>			Light rain on snow, 1.25" for 2 days	02/27/2002	151	na	na	456	5.14	256.49	0.99	81.48	2.47	107.45	1.09	27.88	7.25	145	5.32	150	1.97 3	1.8 7.	20 1	50 <0.0	3 6.51	6.89	27.56
Outline Brook         Uptin an onew, 125 <sup>k</sup> b 24         OUZ         OUZ         I         N        N        N       N	Sheepscot R	Hewett Brook	Light rain on snow, 1.25" for 2 days	02/28/2002	165	na	na	331	5.26	262.47	0.97	79.83	2.59	112.67	1.04	26.60	7.25	145	5.67	160	1.36 2	1.9 7.	68 1	60 <0.0	3 6.50	7.78	31.12
Beakeen Blook         Light nin a moor, 125* 124 mg         022.000         15         14         15        15         15         1	Sheepscot R	Griffin Brook	Light rain on snow, 1.25° for 2 days	02/27/2002	152	na	na	468	4.21	210.08	0.97	79.83	2.83	123.11	1.25	31.98	7.85	157	5.67	160	1.13 1	8.2 6.	24 1	30 <0.0	6.58	7.55	30.20
Sheeped F         Dearborn Brook         Light into meake, 125 for 2 day         COUND C	Sheepscot R	Griffin Brook	Light rain on snow, 1.25" for 2 days	02/28/2002	139	na	na	325	5.25	261.98	1.12	92.18	3.89	169.22	1.27	32.49	8.45	169	8.15	230	0.86 1	3.8 8.	17 1	70 < 0.0	3 6.62	8.71	34.84
Link Steam         Binathen, Link Miniper Link Steam         Light and nerver, 125 for 2day         Q229000         17         100         170         080         170         180        180         180        180        180 <td>Sheepscot R</td> <td>Dearborn Brook</td> <td>Light rain on snow, 1.25" for 2 days</td> <td>02/27/2002</td> <td>151</td> <td>na</td> <td>na</td> <td>437</td> <td>4.67</td> <td>233.03</td> <td>0.91</td> <td>74.89</td> <td>3.03</td> <td>131.81</td> <td>1.34</td> <td>34.28</td> <td>7.35</td> <td>147</td> <td>6.38</td> <td>180</td> <td>2.11</td> <td>34 6.</td> <td>72 1</td> <td>40 &lt;0.0</td> <td>8 6.56</td> <td>7.52</td> <td>30.08</td>	Sheepscot R	Dearborn Brook	Light rain on snow, 1.25" for 2 days	02/27/2002	151	na	na	437	4.67	233.03	0.91	74.89	3.03	131.81	1.34	34.28	7.35	147	6.38	180	2.11	34 6.	72 1	40 <0.0	8 6.56	7.52	30.08
Imake Stamban          Stam        Sta	Sheepscot R	Dearborn Brook	Light rain on snow, 1.25" for 2 days	02/28/2002	153	na	na	289	4.45	222.06	0.84	69.13	2.59	112.67	1.11	28.39	6.30	126	4.96	140	1.44 2	3.3 7.	20 1	50 < 0.0	8 6.50	8.65	34.60
Imake Neurone         Update namees         Lip Arabie names	Tunk Stream	Steuben, lower bridge	Light rain on snow, 1.25° for 2 days	02/28/2002	177	189	0	312	1.02	50.90	0.55	45.27	2.82	122.67	0.46	11.77	0.96	19.1	5.32	150	0.22	3.6 2.	93 E	51 <0.0	3 5.26	8.88	
Inters         Builte nue nue, 125 for 2 drag         Cond         Cond        Cond        Cond       <	Tunk Stream	Unionville bridge	Light rain on snow, 1.25* for 2 days	02/28/2002	118	96.9	21.1	141	0.88	43.91	0.37		2.24		0.34	8.70					0.08	3 2				6.09	
Turk Labs ordit         Upti namo none, 12 <sup>5</sup> br 2 days         02/28 0/20         18         0         0         18         0        0     <	Tunk Stream	Route 182 bridge	Light rain on snow, 1.25* for 2 days		98.8	73.1		108	0.87	43 41					0.37	9.46	0.01		3 54	100							
End       Choose Mits Present       Light aim on serves, 124° for 2 days       0222027       0.8       0.7       1.8.7       0.8       0.2       0.8       1.9.7       0.8.7       1.0.8       0.8.7       0.9      0.9      0.9      0.9       0.9 <t< td=""><td>Tunk Stream</td><td></td><td></td><td></td><td></td><td></td><td></td><td></td><td></td><td></td><td></td><td></td><td></td><td></td><td></td><td></td><td></td><td></td><td></td><td></td><td></td><td></td><td></td><td></td><td></td><td></td><td></td></t<>	Tunk Stream																										
Early Mechany R       Beownedmy Higher Internet more, 125 for 2 days       Q22 mode       Co.       Rot P       Co. <th< td=""><td>East Machias R</td><td></td><td></td><td></td><td></td><td>na</td><td>na</td><td></td><td></td><td>159 18</td><td>0.01</td><td></td><td></td><td></td><td>0.04</td><td></td><td></td><td></td><td></td><td>140</td><td></td><td></td><td></td><td></td><td></td><td></td><td></td></th<>	East Machias R					na	na			159 18	0.01				0.04					140							
Name         Convergion         Charpfield of convergive         Light mine name, 125 for 2 days         Q22         Q         Q         Q         S         Q         Q         Q         Q         Q         Q         P         Q        Q         Q          Q         Q<	Easr Machias R										0110		0147							6.40	0.00						
Cove Brook         Roule IA clove the bidge         Light rain on some, 125° for 2 days         O/2/2/002         116         no	Narraguagus R														0.00												
Cove Blook       Back Winteport Road culvert       Light rain on same, 1.25" for 2 days       O/22/2/O/2       14       no       no       20       4.8       18.8       10.4       28.50       6.55       17       8.15       20       10.7       0.0 </td <td></td> <td></td> <td>-</td> <td></td>			-																								
Soundatisecok Stream         Route 1A above the bidge         Light rain on nave, 125 for 2 days         Q2/B/2002         24.4         na		-										00100															
Pleasant R         Columbia Falls at WSRC         Light rain on sine, 1.25* for 2 day.         O/2 J202002         241         229         12         323         1.5         77.35         0.6         55.86         0.21         10.30         25.9         1.25         10.30         0.5         1.25         10.30         25.9         1.25         10.30         25.9         1.25         10.30         25.9         1.25         10.30         25.9         1.25         10.30         25.9         1.25         10.30         25.9         1.25         10.30         25.9         1.25         10.30         25.9         12.9         10.3         25.9         12.9         10.30         25.9         12.9         10.30         25.9         12.9         10.30         25.9         12.9         10.30         25.9         10.30 <td></td> <td></td> <td>-</td> <td></td>			-																								
Pleasand R         Light rain on save, 125 for 2 days         0228/2002         255         217         38         355         1.9         58.9         2.15         93.9         0.4         1.7         5.9         1.16         5.0         0.0         0.1         5.0         0.0         0.1         5.0         0.0         0.1         5.0         0.0         0.1         0.1         0.0         0.												100120	0.72	000104	0.17					000							
Place         Uptite River         River         River         Rivi															0.0												
Cove Brook         Route 1A above the bidge         Rain on last snow, 2° in Stockton Spr         03/04/2002         114         na         able																											
Cove Brook         Back Winterport Road curvert         Rain on last snow, 2 <sup>1</sup> in Stockton Sp         03/04/2002         13         na         na <td></td> <td>0.00</td> <td></td> <td></td> <td></td> <td>A</td> <td></td> <td></td> <td></td> <td></td> <td></td> <td></td> <td></td> <td></td>															0.00				A								
Souadabscock Stream         Route 1A above the bridge         Rain on last snow, 2° in Stockton Spr         OlyOH/2002         104         na         103         7.55         37.65         1.57         12.91         16.34         0.00         12.01         12.0											411.0																
Narraguagus R       Route 9 bidge       Rain on last snow, 2' In Stockton Spr       03/05/2002       17       160       12       173       103       120       123 <th< td=""><td></td><td></td><td></td><td></td><td></td><td></td><td></td><td></td><td></td><td></td><td></td><td></td><td></td><td></td><td></td><td></td><td></td><td></td><td></td><td></td><td></td><td></td><td></td><td></td><td></td><td></td><td></td></th<>																											
Union R       W Branch of Route 9       Rain on last show, 2° in Stockton Spr       0.3/05/2002       175       no       no       100       110       100 <t< td=""><td></td><td></td><td></td><td></td><td></td><td></td><td></td><td></td><td></td><td></td><td></td><td></td><td></td><td></td><td></td><td></td><td></td><td></td><td></td><td></td><td></td><td></td><td></td><td></td><td></td><td></td><td></td></t<>																											
Machias R         Old Stream at Route 9         Rain on last snow, 2' in Stockton Spr         03/05/2002         24         191         32         231         235         125         126         173         723         53         70.5         5.05         70.6         50.6         70.6         50.6         70.6         50.6         70.6         50.6         70.6         50.6         70.6         50.6         70.6	0 0																										
Machlas R       Mopang stream at Route 9       Rain on last snow, 2° in Stockton Spr       03/05/2002       119       1.03       1.03       0.03									aute a		017 1					0100											
Machlas R       Machlas comp. Route 9       Rain on last snow, 2' in Stockton Spr       03/05/2002       18       172       16       176       178       77.43       0.40       17.2       5.0       0.11       1.1       2.33       0.00       5.12       2.03       0.01       2.03       0.00       5.84       0.00 <th0.00< th="">       5.84       0.0</th0.00<>										The other						0100											
East Machias R       Rocky Brook       Rain on last snow, 2' in Slockton Spr       03/05/2002       11       no       na       160       2.81       12.24       0.26       0.10       2       4.96       10       0.07       1.1       3.94       82       0.08       6.00       9.11       0.07       1.1       0.07       1.1       0.07       1.1       0.07       1.1       0.07       1.1       0.07       1.1       0.07       1.1       0.07       1.1       0.07       1.1       0.07       1.1       0.07       1.1       0.07       1.1       0.07       1.1       0.07       1.1       0.07       1.1       0.07       1.1       0.07       1.1       0.07       0.07       0.01       0.07       0.01       0.07       0.01       0.07       0.01       0.07       0.01       0.07       0.01       0.07       0.01       0.07       0.01       0.07       0.01       0.05       0.03       0.05       0.07       0.01       0.08       0.07       0.01       0.05       0.08       0.07       0.01       0.08       0.08       0.07       0.01       0.05       0.08       0.07       0.01       0.08       0.08       0.08       0.07       0.01																											
East Machias R       Goldis Pool       Rain on last snow, 2° in Slockton Spr       03/05/2002       110       no       no       100       0.00       2.75       119.8       0.30       2.00       3.01       0.00       9.77       3.68       97       0.08       9.00       9.00         East Machias R       Route 9 bridge       Rain on last snow, 2° in Slockton Spr       03/05/2002       111       no       na       115       2.46       122.75       0.68       5.96       2.35       102.23       0.29       7.42       4.25       85       3.90       110       0.17       2.7       3.55       7.4       <0.08       6.27       119.8       0.02       2.00       4.11       0.00       9.77       3.56       7.4       <0.08       6.77       4.08       6.70       0.00       9.77       4.68       9.7       <0.08       6.77       4.08       6.20       0.01       1.6       3.4       0.20       1.11       0.00       0.10       1.6       3.14       0.57       46.91       2.3       100.05       0.28       7.16       1.05       2.1       3.56       1.03       41.20       4.00       0.01       1.6       3.08       1.20       0.02       0.21       3.55															0,444					-							
East Machias R       Route 9 bidge       Rain on last snow, 2' in Stockton Spr       03/05/2002       111       na       na </td <td></td> <td>0.40</td> <td>0.00</td> <td>0.10</td> <td>-</td> <td>4.00</td> <td></td> <td>0.01</td> <td></td> <td></td> <td></td> <td></td> <td></td> <td></td>															0.40	0.00	0.10	-	4.00		0.01						
East Machlos R       Beaverdam Stream       Rain on last snow, 2' in Stockton Spr       03/05/2002       145       124       21       157       1.63       81.34       0.05       2.63       10.00       0.28       7.12       4.20       0.10       1.6       3.94       82       0.00       5.35       12.2       41.20         Narraguagus R       Baker Brook       High but falling river stage       03/14/2002       167       1.51       18       165       2.14       106.79       0.49       40.33       1.48       64.38       0.27       6.91       1.81       36.2       1.84       52       0.01       1.6       3.70       77       <0.08						1.1.1																			0.000		
Narraguagus R       Baker Brook       High but falling fiver stage       03/14/2002       167       111       165       0.49       0.03       1.48       64.38       0.27       6.91       1.81       3.62       1.84       52       0.10       1.6       0.38       0.27       6.91       1.81       3.62       1.84       52       0.11       1.7       3.66       72       <0.08       5.59       6.28       25.12         Narraguagus R       Sinclair Brook       High but falling fiver stage       03/14/2002       147       125       22       146       1.12       55.89       0.46       37.86       1.52       6.91       1.13       22.6       1.84       52       0.11       1.7       3.46       72       <0.08																											
Narroguagus R       Sinclair Brook       High but falling river stage       0.3/14/2002       147       125       22       146       1.12       55.89       0.46       37.86       1.52       6.612       0.27       6.91       1.13       20.6       1.11       0.30       1.10       0.00       1.10       0.11       1.7       6.08       0.10       1.01       0.01       1.01       0.01       1.01       0.01       1.01       0.01       1.01       0.01       1.01       0.01       1.01       0.01       0.11       1.7       0.08       0.50       0.28       0.11       0.1       0.11       1.7       0.08       0.50       0.28       0.11																											
Narroguagus R         Bobcat Brook         High but falling river stage         03/14/2002         152         121         31         150         1.02         50.90         0.46         37.86         1.63         70.91         0.18         4.60         0.79         1.03         50.7         20.12         50.7         20.12         50.7         20.12         50.7         20.12         50.7         20.12         50.7         20.12         50.7         20.12         50.7         10.8         4.60         0.79         10.8         4.60         0.79         10.8         4.60         0.79         10.8         4.60         0.79         10.8         4.60         0.79         10.8         4.60         0.79         10.8         4.60         0.79         10.8         4.60         0.79         10.8         4.60         0.79         10.8         4.60         0.79         10.8         4.60         0.79         10.8         4.60         0.79         10.8         4.60         0.79         10.8         4.60         0.79         10.8         4.60         0.79         10.8         4.60         0.79         10.8         4.60         0.79         10.8         4.60         0.79         10.8         4.60         0.79																											
Norraguagus R         Pork Brook         High but falling river stage         03/14/2002         186         153         33         184         1.07         53.9         0.35         28.81         1.74         75.89         0.21         5.37         1.08         21.6         1.81         51         0.08         1.3         2.35         49         0.11         5.11         10.1         40.40           Narraguagus R         Humpback Brook         High but falling river stage         03/14/2002         174         150         24         174         1.79         89.32         0.47         38.68         1.49         64.82         0.3         7.67         2.05         41         1.74         49         0.07         1.2         3.75         78         <0.08			0 0 0																					-			
Narraguagus R         Humpback Brook         High but falling river stage         0.3/14/2002         174         150         24         174         1.79         89.32         0.47         38.68         1.49         64.82         0.3         7.67         2.05         41         1.74         49         0.07         1.2         3.75         78         <0.08         5.66         9.77         39.08           Narraguagus R         Gould Brook         High but falling river stage         03/14/2002         158         136         22         184         1.85         92.32         0.43         35.39         1.5         65.25         0.32         8.19         2.27         45.3         1.63         46         0.07         1.2         3.60         75         <0.08																									-		
Norraguagus R         Gould Brook         High but falling river stage         03/14/2002         158         136         22         184         1.85         92.32         0.43         35.39         1.5         65.25         0.32         8.19         3.40         67.9         1.2         3.60         7.7         <0.08         6.20         7.11         3.40         67.9         1.2         2.50         52         <0.08         6.22         5.86         9.91         3.9.64           Norraguagus R         Barrell Brook         High but falling river stage         03/14/2002         68.9         58.9         10         69.9         1.52         75.85         0.36         29.63         1.51         65.69         0.32         8.19         3.40         67.9         1.49         42         0.12         2         2.50         52         5.86         2.9         5.81         23.24																											
Narraguagus R Barrell Brook High but falling river stage 03/14/2002 68.9 58.9 10 69.9 1.52 75.85 0.36 29.63 1.51 65.69 0.32 8.19 3.40 67.9 1.49 42 0.12 2 2.50 52 <0.08 6.22 5.81 23.24			0												0.0									-			
											0																
Horroguogus k w branch of the mainstern High but falling river stage 03/14/2002 159 130 29 161 1.9 94.81 0.46 37.86 1.56 67.86 0.3 7.67 3.32 66.4 1.67 47 0.09 1.5 3.12 65 <0.08 6.17 8.81 35.24											0.00															5.81	23.24
	Managuagus R	w branch of the mainstem	high but tailing river stage	03/14/2002	159	130	29	161	1.9	94.81	0.46	37.86	1.56	67.86	0.3	7.67	3.32	66.4	1.67	47	0.09	.5 3.	12 6	<0.0	6.17	8.81	35.24

Intry Stream         Uniconvile InSigne         Spring boardiow         03/20/2002         29.8         0.0         0.3         20.4         20.0         0.0         4.0         1.0         0.0	Y         O           6.03         3.84         15.38           5.16         3.15         12.60           5.81         3.16         12.64           5.83         2.11         8.44           7.40         8.25         33.00           6.47         6.11         24.44           6.28         8.88         35.52
Pick Bitsam         Sping baseflow         G3/20/202         34         no         no         64         97.00         C         F	5.16         3.15         12.60           5.81         3.16         12.64           5.83         2.11         8.44           7.23         5.61         22.44           7.40         8.25         33.00           6.47         6.11         24.44
Pick Bitsam         Sping baseflow         G3/20/202         34         no         no         64         97.00         C         F	5.16         3.15         12.60           5.81         3.16         12.64           5.83         2.11         8.44           7.23         5.61         22.44           7.40         8.25         33.00           6.47         6.11         24.44
Turk Stream         Spring Dasaflow         G3/20002         4.5         r.o.	5.16         3.15         12.60           5.81         3.16         12.64           5.83         2.11         8.44           7.23         5.61         22.44           7.40         8.25         33.00           6.47         6.11         24.44
Turk Stream         Uniconvib endage         Spring basellow         COV_00002         293         no         no         457         100         637         840         63         64         100         617         630         63         64         100         617         630         63         64         100         617         630         63         64         100         617         630         63         64         100         617         640         617         640         617         640         617         640         617         640         617         640         617         640         617         640         641         640         640         640         640         641         640         641         640         640         641         640         641         640         641         640         641         640         641         640         641         640         641         640         641         640         641         640         641         640         641         640         641         641         641         641         641         641         641         641         641         641         641         641         641         6	5.16         3.15         12.60           5.81         3.16         12.64           5.83         2.11         8.44           7.23         5.61         22.44           7.40         8.25         33.00           6.47         6.11         24.44
Turk Stream         Roule 12 pridge         Spring baseflow         Old/20/202         29.8         no         no         37.9         19.8         24.2         19.8         19.8         10.6         11.8         29.9         18.8         19.8         10.6         11.8         29.9         18.8         19.8         10.8         11.8         29.9         18.8         10.8         10.8         11.8         29.9         18.8         10.8         11.8         29.9         18.8         10.8        10.8	5.81         3.16         12.64           5.83         2.11         8.44           7.23         5.61         22.44           7.40         8.25         33.00           6.47         6.11         24.44
Turk Lots outler         Spring Dassition         Old 2/1/202         F/2	5.83 2.11 8.44 7.23 5.61 22.44 7.40 8.25 33.00 6.47 6.11 24.44
Cove Brook       Route 1 A doove the bridge       Stormwolte, 2.9* in Columbia Folis       G3/27/2002       72.9       no       no       72.9       rest of the columbia folis	7.23         5.61         22.44           7.40         8.25         33.00           6.47         6.11         24.44
Soundabaccok Stream         Route 1A above the biddle         Stormworter, 2.9 in Columbia Fails         G3/27/2002         87.6         n.n         n.n         17.4         9.5         47.45         1.93         158.84         9.07         433.70         0.05         16.83         2.00         2.30         4.00         2.30         4.00         2.30         4.00         2.30         4.00         2.30         4.00         2.30         4.00         2.30         4.00         2.30         4.00         2.30         4.00         2.30         4.00         2.30         4.00         2.30         4.00         2.30         4.00         2.30         4.00         2.30         4.00         4.00         2.30         4.00         2.30         4.00         2.30         4.00         2.30         4.00         2.30         4.00         2.30         4.00         4.00         2.30         4.00	7.40 8.25 33.00 6.47 6.11 24.44
Ducktop River         Roule 9 bridge         Stormwater, 2* In Columbia Fails         0.3/27/2002         91         n.n.         n.n.         116         2.3         116/27         0.43         550         0.49         6.38         180         0.28         3         466         97         0.08         6         0.08         2.3         466         97         0.08         6         0.08         1.0         0.02         1.0         0.02         1.0         0.02         1.0         0.02         1.0         0.02         0.03         0.02         0.03         0.02         0.03         0.02         0.03         0.02         0.03         0.03         0.03         0.03         0.03         0.03         0.03         0.03         0.03         0.03         0.03         0.03         0.03         0.03         0.03         0.03         0.03         0.03	6.47 6.11 24.44
Normaginguage R         Route 9 bridge         High flows from 3/27         03/29/2002         15         no         na         149         2.15         107.29         0.47         38.88         3.22         140.07         0.31         7.93         3.45         66         6.83         180         0.12         1.9         3.85         70         40.08           Cance Brock, Pleasant R Lake Route 9 bridge         High flows from 3/29         03/29/2002         15         13         65.37         0.35         2.84         1.51         66.38         1.91         5.4         0.62         1.91         5.4         0.61         2.4         4.05         0.74         4.008         0.7         1.2         2.2         57         4.008         0.8         1.13         1.53         65.0         0.31         1.91         5.4         0.7         1.2         2.2         57         4.008         0.8         1.18         1.81         1.81         6.1         1.91         5.5         6.6         0.3         1.21         1.92         57         4.08         0.8         1.21         1.92         57         4.08         0.8         1.21         1.22         2.35         7.4         0.08         2.25         8.4 <t< td=""><td>or or o</td></t<>	or o
Conce Brook, Pleasant R Loke Route P bidge       High flows from 3/28       03/29/2002       85.5       no       no       92.7       1       49.90       0.37       30.45       1.73       75.28       0.23       5.88       2.11       42.2       2.02       57       0.16       2.6       35.5       74       <0.08       2         Machias R       Mopang stream of Route 9       High flows from 3/29       03/29/2002       71.9       na       85.5       n.0       0.92       52.88       1.51       65.69       0.31       7.83       8.88       7.2       1.02       2.02       57       0.16       2.6       3.58       74       4.005         Pleasant R       West Ithle River       High flows from 3/31       03/28/2002       101       195       0       259       0.99       0.94       0.43       5.88       0.44       0.65       7.4       1.05       7.4       1.05       7.4       1.05       7.4       1.05       7.4       1.05       7.4       1.05       7.4       1.05       7.4       1.05       7.4       1.05       7.4       1.05       7.4       1.05       7.4       1.05       7.4       1.05       7.4       1.05       7.4       1.05       7.4	
Mochols R       Mopping stream of Route 9       High flows from 3/2P       03/2P/2002       19       na       B35       1.31       65.7       0.35       28.81       1.51       65.80       0.31       7.98       3.18       63.1       1.91       54       0.07       1.2       2.95       54       0.00       0         Pleasant R       West Liftle River ead       High flows from 3/31       03/2B/2002       190       100       259       0.83       1.88       61.78       0.38       2.6       0.97       1.02       2.0       2.7 <th2.7< th="">       2.7       <th2.7< th=""> <th< td=""><td>6.28 2.86 11.44</td></th<></th2.7<></th2.7<>	6.28 2.86 11.44
Pleasant R       Little River, east       High flows from 3/30       03/28/2002       19       21       30       9.94       49.9       0.49       40.33       1.83       40.78       0.38       9.72       1.02       20.3       3.26       92       0.12       1.9       2.74       67       <0.05         Pleasant R. Columbia Fails       Wost Little River       High flows from 3/31       03/28/2002       101       199       0       259       0.83       41.4       0.43       35.9       61.56       0.40       0.29       7.3       1.99       56       0.10       2.7       2.08       2.00       2.05       0.83       0.44       0.40       0.29       7.4       1.99       56       0.10       2.7       2.60       0.83       0.44       0.48       0.50       0.43       0.58       0.44       0.45       0.44       1.64       0.41       1.00       1.7       58.80       0.33       1.81       1.03       0.41       1.0       1.0       1.0       1.0       1.01       58.80       0.33       1.81       1.01       1.01       1.01       1.01       1.03       0.41       1.01       1.02       1.03       3.0       0.0       0.0       0.0       0.0 </td <td>6.23 7 28.00</td>	6.23 7 28.00
Pleasant R       West Little River       High flows from 3/31       03/28/2002       191       190       0       259       0.99       4.84       1.63       66.56       0.27       0.51       0.37       7.3       1.99       5.0       0.07       2.7       2.80       0.17       2.7       2.80       0.07       0.07       0.31       1.50       29.9       2.87       6.1       0.20       2.87       6.1       0.20       2.87       6.1       0.20       2.87       6.1       0.20       2.87       0.10       2.99       9.49.40       0.45       37.04       1.84       80.40       0.33       1.84       1.60       2.97       2.87       6.1       0.20       2.87       0.10       2.97       0.31       1.74       49       0.10       2.10       2.05       0.03       3.53       1.89       8.22       0.32       8.19       6.4       1.0     <	5.05 12 48.00
Machias R       Holmes Fails birldge       Stormwarter, 2° in last 5 days       04/04/2002       149       151       18       06.17       0.13       0.14       10.18       00.00       0.12       1.42       1.83       0.14       0.14       0.13       0.14       0.14       0.14       0.13       0.14       0.14       0.15       0.14       0.14       0.15       0.14       0.14       0.15       0.14       0.14       0.16       0.13       0.14       0.16       0.13       0.14       0.16       0.13       0.14       0.16       0.13       0.14       0.16       0.13       0.14       0.16       0.13       0.14       0.16       0.12       0.14       0.16       0.12       0.14       0.16       0.12       0.14       0.16       0.12       0.14       0.16       0.12       0.14       0.16       0.12       0.14       0.16       0.12       0.14       0.16       0.12       0.14       0.16       0.12       0.14       0.16       0.15       0.10       0.13       0.14       0.13       0.12       0.14       0.16       0.11       1.8       2.19       0.10       1.8       0.10       1.1       2.10       0.16       0.11       1.8       0.10 <td>4.66 14 56.00</td>	4.66 14 56.00
Machias R       Bear Brook (OLD 16)       Stormwater, 2 <sup>a</sup> In last 5 days       Out/4/2002       174       68       256       1.00       60.01	5.22 10.9 43.60
Machias R       Jae Hill Brook (CLD 19)       Stormwater, 2* in last 5 days       Od/04/2002       113       93.6       110       1.17       563.8       0.38       0.13       71.6       1.22       21.8       1.03       4.0       N       <1.0       2.70       36       2.70       36       2.70       36       2.70       36       2.70       36       2.70       36       2.70       36       2.70       36       2.70       36       2.70       36       2.70       36       2.70       36       2.70       36       2.70       36       0.70       76.56       0.24       6.14       0.48       -9.5       1.35       38       ND       <1.0       2.70       36       400       0.00       1.17       56.88       0.47       38.88       1.77       73.95       0.24       6.14       1.37       27.3       1.63       40       0.10       1.0       3.12       65       40.00       60       60.10       61.0       1.17       55.88       0.47       38.88       1.77       73.95       0.24       6.14       1.37       27.3       1.63       40.01       1.0       3.12       61.0       61.0       1.10       36.0       0.0       1.0	5.44 11 44.00
Machias R       Big Springy Book (MAC 13)       Stormwater, 2* In last 5 days       Od/04/2002       267       211       56       0.07       1.61       1.07       76.56       0.24       6.14       0.03       7.9       1.91       3.4       ND       <1.0       3.40       ND       <1.0       3.40       ND       <1.0       3.40       ND       <1.00       3.40      ND       <1.00	4.99 13 52.00
Machias R       Holmes Brook (MAC 15)       Stormwater, 2* In last 5 days       04/04/2002       188       159       29       107       15.8       0.00       24.6       1.7       73.95       0.24       6.14       1.37       73.95       0.24 </td <td>5.00 7.79 31.16</td>	5.00 7.79 31.16
Machlas R       New Stream (MAC 27)       Stormwater, 2* In last 5 days       04/04/2002       17       17.4       43       227       1.0       59.38       0.47       50.37       0.23       5.88       0.61       1.01       2.10       1.03       2.10       1.03      1.03       1.03	4.61 17 68.00
Machias R       Sam Hill Stream (OLD 17)       Stormworter, 2* In lasts 5 days       Od/04/2002       126       98.7       27.3       125       1.3       64.87       0.14       1.9       82.65       0.27       6.81       1.01       0.08       10.2       0.08       10.2       0.08       10.2       0.08       10.2       0.08       10.2       0.08       10.2       0.08       10.2       0.08       10.2       0.08       10.2       0.08       10.2       0.08       10.2       0.08       10.201       10.4       52.0       0.08       10.01       0.010       10.2       10.4       52.0       0.06       10.31.4       52.0       0.08       10.01       0.010       10.2       0.016       10.31.4       52.0       0.016       10.31.4       52.0       0.016       10.31.4       52.0       0.016       10.31.4       52.0       0.016       10.31.4       52.0       0.016       10.31.4       52.0       0.016       10.31.4       0.02       0.016       10.31.4       0.02       10.016       0.010       10.31       0.016       10.31.4       0.02       0.016       10.31.4       0.016       10.31       0.016       10.31       0.016       10.31.4       0.02       0.016       <	5.19 11.6 46.40
Machias R       Joe Meadow Brook (MAC 28)       Stormwarter, 2* In last 5 days       Ox/04/2002       119       100       115       129       1.1       150       120       10.1       2.00       10.1       2.11       1.64       32       0.06       1.2       3.11       1.01       2.01       1.64       32       0.06       1.2       3.11       1.01       2.01       1.64       32       0.06       1.2       3.11       1.01       2.01       1.64       32       0.06       1.2       3.11       1.01       2.01       1.64       32       0.06       2.11       2.41       68       0.10       2.31       1.0       2.06       6.55       2.44       48.8       1.86       53       0.10       1.6       2.93       61       -0.08       53       50.1       1.01       2.01       1.04       8.0       1.01       2.01       1.04       8.0       1.01       2.01       1.01       2.01       1.01       2.01       1.01       2.01       1.01       2.01       1.01       2.01       1.01       2.01       1.01       2.01       1.01       2.01       1.01       2.01       1.01       2.01       1.01       2.01       1.01       2.01       1.01	5.01 10.7 42.80
Machlas R       Old Stream at Bear Br. Road       Stormwater, 2* In last 5 days       04/04/2002       158       151       7       187       1.57       78.34       0.47       38.88       1.88       61.76       0.26       6.65       2.44       48.8       1.68       53       0.10       1.6       2.29       61       <0.08       5         Unlon R       Middle Branch af Route 9       Stormwater, 2* In last 5 days       04/04/2002       119       96.8       22.2       115       1.62       80.84       0.43       35.99       2.35       102.23       0.38       9.72       2.09       41.7       32.8       92       0.07       1.2       2.59       54       0.14       54       56       2.44       48.8       13.78       0.26       6.65       2.44       48.8       1.88       53.79       32.88       9.72       2.09       41.7       32.86       92       0.7       1.2       2.59       54       0.14       56       56       0.08       45.8       57.9       34.0       31.6       70.25       34.9       151.8       73.49       151.8       73.49       151.8       73.49       151.8       50.8       90.10       10.8       10.8       10.8       10.8       <	5.28 9.23 36.92 5.20 8.54 34.16
Union R       Middle Branch at Route 9       Stormwater, 2* In last 5 days       04/04/2002       119       96.8       22.2       115       1.62       80.84       0.43       35.39       2.35       102.8       0.38       9.72       2.09       11.7       32.8       92       0.07       1.2       2.59       54       0.14       50.00       50.00       100 <t< td=""><td>5.20 8.54 34.16 5.86 9.88 39.52</td></t<>	5.20 8.54 34.16 5.86 9.88 39.52
Machias R       Honeymoon Brook (OLD 22)       Spring baseflow       04/11/2002       134       86.4       47.6       149       2.13       106.29       0.59       48.56       7.96       346.26       0.38       9.72       1.38       27.6       12.05       340       ND       <1.0       3.94       82         Machias R       Pembroke Stream (MAC 29)       Spring baseflow       04/11/2002       283       177       106       279       1.07       53.99       0.38       11.2       3.49       15.82       0.26       6.65       -0.08       -1.5       3.90       110       ND       <1.0       2.88       60       44.05         Machias R       Lanpher Brook (MAC 9)       Spring baseflow       04/11/2002       116       na       na       117       3.14       156.69       0.49       40.33       1.76       6.40       12.8       1.62       4.80       1.62       6.85       1.66       0.04       112       1.52       4.30       100       10.370       77       6.40       1.38       0.41       0.40       1.62       9.70       1.86       8.01       1.25       4.30       ND       <1.0       3.70       3.70       1.86       8.01       1.26       6.40 <td>5.76 9.62 38.48</td>	5.76 9.62 38.48
Macchias R       Pembroke Stream (MAC 29)       Spring baseflow       04/11/2002       283       177       106       279       1.07       53.39       0.38       31.27       3.49       151.82       0.26       6.65       -0.08       -1.5       3.90       110       ND       <1.0       2.88       60       40         Machias R       Lanpher Brook (MAC 90)       Spring baseflow       04/11/2002       116       na       na       117       3.14       156.89       0.49       40.33       1.76       76.56       0.41       10.49       6.40       128       1.52       4.3       ND       <1.0       3.70       77       64         Machias R       Dead Stream-Fist Lake (OLD 25)       Spring baseflow       04/11/2002       120       147       63       202       1.91       95.31       0.37       3.04       1.86       8.01       1.26       6.40       1.38       2.43       ND       <1.0       3.27       7.6       6.40       1.38       2.6       6.40       1.33       2.6       0.41       2.38       0.41       2.48       0.41       2.48       0.41       2.48       0.41       2.48       0.41       2.48       0.40       1.03       2.6       6.40	5.73 7.75 31.00
Machias R       Lanpher Brook (MAC 9)       Spring baseflow       04/11/2002       116       no       no <td>4.86 14.6 58.40</td>	4.86 14.6 58.40
Machias R         Dead Stream-Boles Lake (OLD24)         Spring baseflow         04/11/2002         236         155         81         238         1.45         72.36         0.48         39.50         2.25         97.88         0.25         6.40         1.33         2.6.5         1.74         49         ND         <1.0         3.12         6.5         91           Pleasant R         Columbic Falls at WSRC         Stormwarer, 2 day total 2.75         04/15/2002         220         177         43         293         1.26         62.87         0.5         11.15         2.85         1.39         27.7         3.05         86         0.11         1.7         2.31         48         <0.08	6.59 7.64 30.56
Pleasant R Columbia Falls at WSRC Stormwater, 2 day total 2.75* 04/15/2002 220 177 43 293 1.26 62.87 0.5 41.15 2.85 123.98 0.34 8.70 1.39 27.7 3.05 86 0.11 1.7 2.31 48 <0.08 5	5.41 13.2 52.80
Norraguingus D. Chemidial di cappor Stranurdez 2 doutetal 7.5° 04/16/002 200 1/1 30 201 1/2 30 000 1/1 1/2 30 0/0 1/1 1/2 30 0/0 1/1 1/2 31 48 20/0 5	5.38 12.6 50.40
	5.36 13.7 54.80
	5.86 11.4 45.60
Union D. Middle December 20 and 0 0 0 0 0 0 0 0 0 0 0 0 0 0 0 0 0 0 0	5.59 8.64 34.56
Ducktrop Diver Date 5 agree Chevitate 2 5 - 0 - 0 - 0 - 0 - 0 - 0 - 0 - 0 - 0 -	5.86 11.3 45.20
Shappeort P Pointe 126 agriga site Stampurger 2 doubted 275* 04/14/2002 100 pg pg 247 2.70 400 c0 0 c1 4.10 00 c0 1 4.10 00 c0 0 c	6.41 7.21 28.84 6.86 8.08 92.32
Shapecot D Wat Branch of House Rd Starmurster 2 doubted 2 751 0411/2002 122 co.05 0	5.86 8.08 92.32 5.82 9.04 36.16
Sheensont P. Bolemon Brook Stermounder 2 doutetal 2751 04/14/2000 558 and an 100 500 0	7.11 5.34 21.36
Shappeort D Manday Brook Stampington Diday table 2751 0404/0000 400	6.78 7.85 31.40
Sheepscot R Hewett Brook Stormwater, 2 day total 2.75* 04/16/2002 153 na na 242 6.58 328.34 1.06 87.24 4.18 181.83 1.13 28.91 11.00 220 7.09 200 0.22 3.6 7.20 150 <0.08 6	5.84 9.07 36.28
	5.18 11.8 47.20
	5.89 9.53 38.12
	5.33 11.8 47.20
	7.01 4.3 17.20
	5.80 10.6 42.40
Shappeot P. Double 126 aguing effect of detated 2 64 (10202 201 140 00 207 1.11 30.33 0.39 32.10 2.34 110.49 0.22 5.63 0.39 19.0 2.55 72 ND <1.0 2.07 43 <0.08 5	5.24 14.1 56.40
Chappent D Wort Branch of House Dot Champenter D doubted 0 751	5.98 8.09 32.36
Sheepscht P. Palama Brook Sheepscht P. De 1990 101 10 10 10 10 10 10 10 10 10 10 10 1	7.01 6.29 25.16
Sheepscal P. Mendow Brok Starmunder 2 doubted 17 5% 0.51/02/2002 4/9 2 rot 10 4/10 20102 0.00 0/07/12/2010 2005 11:05 205 11:0	7.20 5.5 22,00
Sheepscat P Chart Brack Stampurger 2 doubted 275% 05/14/0000 124 or 0.00 10/00/00/00/00/00/00/00/00/00/00/00/00/0	5.92 7.52 30.08
Sheepschill Chart Brook Starmuster 2 doutetel 2 28" 05/04/0002 109 per 2 doutetel 2 28" 05/04/04/04/04/04/04/04/04/04/04/04/04/04/	08 0.76 00.04
Sheepscot P Griffin Brook Stormurster 2 dou total 2 75th 06/14/0002 138 per per 4/58 200 51 000 per 51 0000 per 51 000 per 51 000 per 51 000 per 51 000 pe	5.98 9.76 39.04
Sheepscot R Wingood Brook Stormwater, 2 day total 2.75" 05/14/2002 240 na na 2.38 118.76 0.76 62.55 2.37 103.10 0.76 19.44 5.70 114 2.94 83 0.48 7.7 3.46 72 c0.08 6	5.45 12.4 49.60
Sheepscot R Branch Brook Stormwater, 2 day total 2.75* 05/15/2002 23.6 na na 8.82 440.12 0.96 79.01 4.33 188.36 1.1 28.14 17.80 356 9.57 270 ND <1.0 7.88 160 <0.08 7	5.45 12.4 49.60 5.90 9.72 38.88
Sheepscat R Dearborn Brook Stormwater, 2 day total 2.75* 05/14/2002 155 no na 4.86 242.51 0.86 70.78 3.44 149.84 1.04 26.60 11.80 236 5.67 160 0.19 3.1 4.80 100 <0.08 6	5.45 12.4 49.60 5.90 9.72 38.88

Total P µg/L	SPCond µSi/cm	Ts:s mg/L	Turbidity NTU	Cation Sum	Anion Sum	ì
nd		20.00	7.00	394.98	418.96	
15	56.90	na	na	393.72	444.40	
20	41.00	na	na	280.27	322.34	
14	39.20	na	na	264.64	312.62	
2.2	30.80	na	na	201.70	234.58	
20	154.00	na	na	1213.47	1363.20	
21	138.00	na	na	1090.62	1220.74	
31	178.00	na	na	1405.13	1542.92	
120	106.00	76.00	30.00			
				824.37	936.14	
61	86.50	30.00	8.50	656.60	727.50	
110	168.00	68.00	28.00	1289.27	1442.00	
70	59.80	32.00	13.00	447.37	495.08	
43	57.00	17.00	7.50	445.45	491.78	
91	60.70	39.00	17.00	461.86	511.06	
50	56.60	19.00	9.00	456.29	493.78	
41	59.90	9.00	4.20	459.17	506.72	
15	57.20	2.00	1.50	435.26	478.28	
49	60.50	12.00	8.00	473.29	504.36	
29	62.40	3.00	4.60	481.57	518.02	
50	58.90	17.00	9.60	444.99	495.40	
34	72.40	8.00	5.80	555.85	617.64	
46	63.10	7.00	7.00	474.01	531.08	
25	56.50	3.00	3.20	432.25	473.90	
39	34.30	na	na	230.60	269.22	
9.6	26.90	na	na	180.50	203.66	
9.8	27.60	na	na	178.21	178.16	
3.2	31.30	na	na	205.88	237.88	
64	55.60	na	na	383.26	449.74	
17	47.80	na	na	350.27	392.58	
35	29.10	16.00	7.50	224.71	226.30	
77	76.50	29.00	14.00	602.76	661.44	
39	66.60	3.00	5.00	513.18	558.80	
38	134.00	12.00	7.60	1052.84	1195.00	
38	33.30	14.00	6.60	259.63	267.80	
26	31.20	7.00	3.80	218.17	227.40	
26	32.10	14.00	4.00	201.51	213.10	
40	71.00	13.00	7.70	517.34	589.48	
26	63.60	5.00	3.70	461.85	522.94	
24	115.00	4.00	4.60	822.78	962.60	
15	27.40	na	na	223.73	224.20	
14	35.10	na	na	281.86	296.60	
16	34.60	na	na	280.57	295.10	
10	25.70	na	na	198.36	207.50	
13	28.40	na	na	221.15	218.90	
10	42.70	na	na	269.28	293.10	
12	41.60	na	na	305.64	345.58	
9.7	37.30	na	na	288.36	312.90	
9.6	34.30	na	na	235.46	253.40	
5.9	27.30	na	na	218.40	218.00	
4.4	22.80	na	na	166.77	173.42	
3.5	23.80	na	na	164.27	174.88	
5.9	22.40	na	na	163.26	163.30	
7.4	26.00	na	na	200.49	208.28	
13	25.30	- na	na	201.14	207.14	
5.6	22.50	na	na	179.35	187.14	
8.3	25.70	na	na	208.20	215.14	

				Sier.			
4	2,			0	×. 6	14 A 16	5
à	C2 20	5	4	v	X	1	
X	Co	X	N		07	D'	
×					0	1	
7.9	31.90	na	na		225.62	200.00	
5.3	32.50	na	na		202.47	222.60	
4.4	30.20	na	na		192.32	219.54	
2.8	26.20	na	na		170.50	196.14	
31	101.00	13.00	6.10		785.03	910.74	
23	140.00	6.20	6.00		1083.71	1243.50	
10	43.50 40.90	na	na		312.35	374.84	
5	21.10	na	na		293.97 161.49	356.42	
6.2	22.10	na	na		167.79	200.30	
15	26.90	na	na		178.73	219.20	
17	24.80	na	na		150.27	169.00	
16	25.40	na	na		173.89	207.80	
12	22.20	na	na		185.73	178.70	
10	23.30	na	na		176.69	180.40	
5	23.20	na	na		172.08	164.96	
7	28.80	na	na		160.73	156.50	
11	22.30	na	na		178.65	175.50	
10	29.40	na	na		219.02	226.60	
8.5	23.40	na	na		186.52	181.02	
7	21.80	na	na		169.84	170.26	
11	23.30	na	na		205.45	203.92	
7.6	27.80	па	na		228.17	227.38	
9.3	62.60	na	na		510.82	480.60	
6.8	25.70	na	na		243.13	226.90	
5	29.12	na	na		284.06	278.56	
13	24.00	na	na		213.32	190.00	
7.6	24.10	na	na		216.13	190.90	
17	27.20	na	na		236.70	218.20	
14	26.70	na	na		247.71	224.80	
12	34.10	na	na		277.75	256.66	
8.6 10	28.60	na	na		256.80	230.60	
10	51.90	na 3.20	na		332.44	320.04	
20	59.20	5.40	2.10		428.66 485.13	430.72 472.36	
9.7	61.20	1.10	0.70		465.13	472.36	
7.6	68.10	0.00	0.30		595.81	574.70	
19	74.60	1.40	3.10		626.32	609.88	
25	36.90	12.00	1.60		330.64	310.50	
20	69.20	2.10	3.00		570.45	572.72	
18	42.20	1.10	2.10		370.80	361.50	
8.3	92.90	0.00	0.30		769.36	758.20	
18	57.00	1.50	2.10		497.13	481.00	
nd	27.20	na	na		203.60	191.00	
21	61.60	5.10	3.50		462.15	512.16	
29	69.50	6.80	4.30		394.70	429.96	
17	59.70	1,70	1.30		458.91	497.10	
7.6	77.00	0.30	0.30		598.31	655.48	
24	73.80	3.1	5.00		564.29	611.74	
16	41.70	1.30	1.60		334.11	350.10	
33	64.00	9.00	5.60		493.86	546.58	
36	37.90	3.70	3,60		303.85	326.70	
3.9	99.80	0.00	0.50		735.62	802.44	
25	63.90	3.90	3.90		489.54	539.50	

Figure 1. Average stream flow conditions in Maine from USGS "Water Watch" website. Data i given for October and November 2002 as well as flows from 1999-2000.

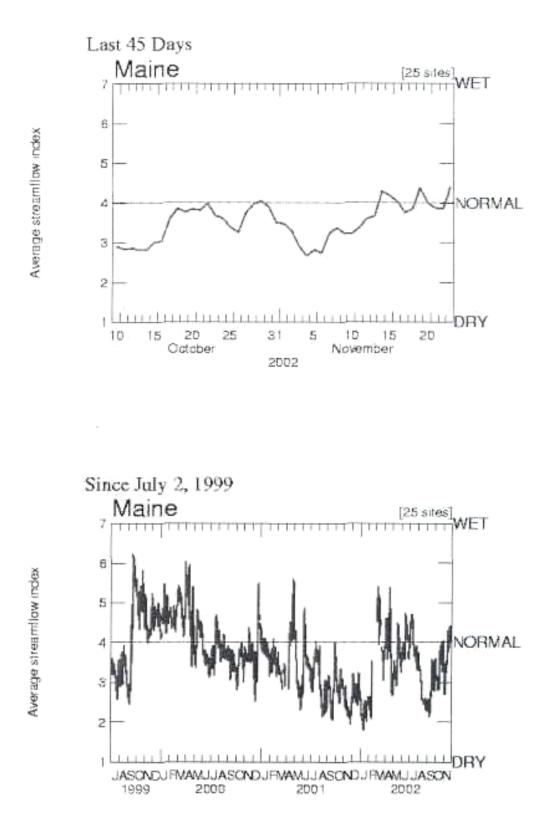


Figure 2. Field and lab pH data from Tunk Stream. All samples were taken from the bridge on Route 182 (the Black Woods Road). Hand written initials next to data points indicate the source of the data. MW is a field measurement by Mark Whiting. DS is a field measurement made by Dennis Shellabarger of the Friends of Tunk. UM is a lab pH by the George Mitchell Center.

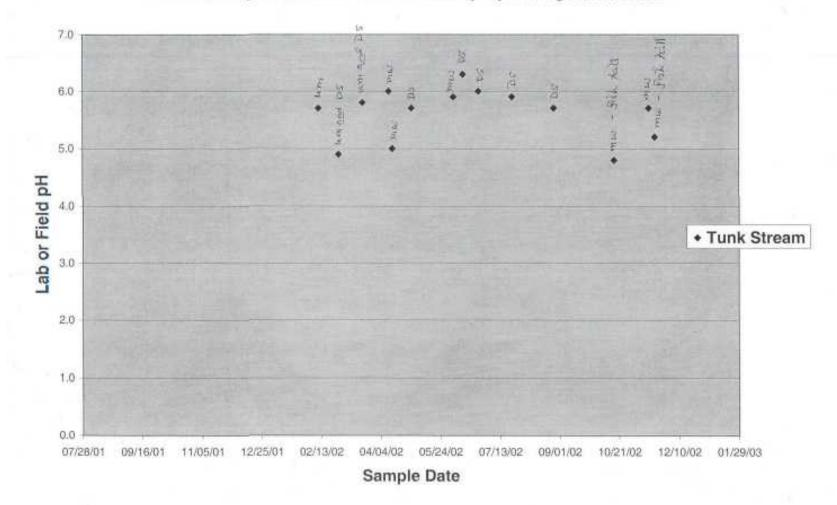


Figure 3. Field and lab pH data from the Pleasant River at Columbia Falls. Hand written initials next to data points indicate the sources of the data. MW is a field measurement by Mark Whiting. UMM is a field measurement by Prof. Alan Lewis's salmon biology class. JvdS is a field measurement from Jacob vandeSande. UM is a lab pH by the George Mitchell Center. The question mark is a value that appears to be unrealistic given the other data points.

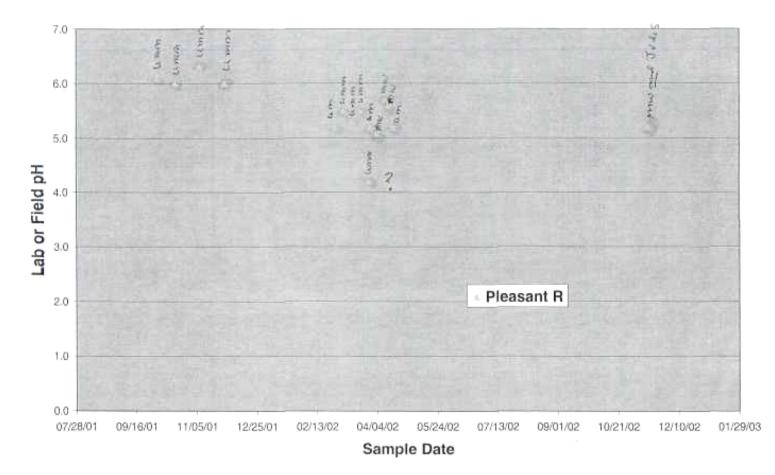
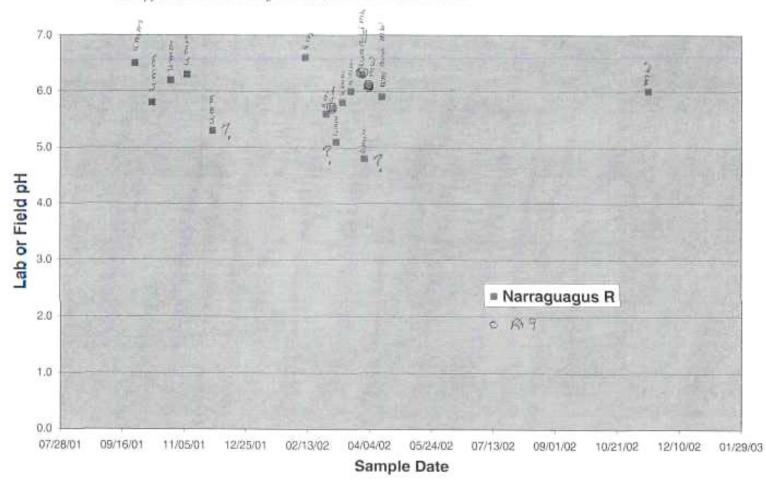


Figure 4. Field and lab pH data from the Narraguagus R. Most samples are from downtown Cherryfield, but three data points are from the bridge on Route 9 (these are marked by hand drawn circles around the data point). Initials indicate the sources of the data. MW is a field measurement by Mark Whiting. UMM is a field measurement by Prof. Alan Lewis' salmon biology class. UM is a lab pH from the George Mitchell Center. Question marks indicate values that appear to be unrealistic given the other available information.



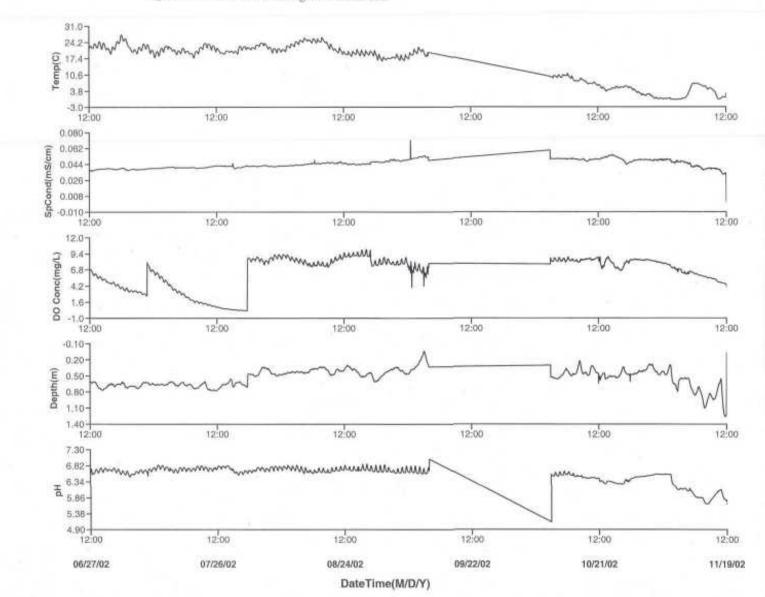


Figure 5. Data sonde recording for Old Stream.

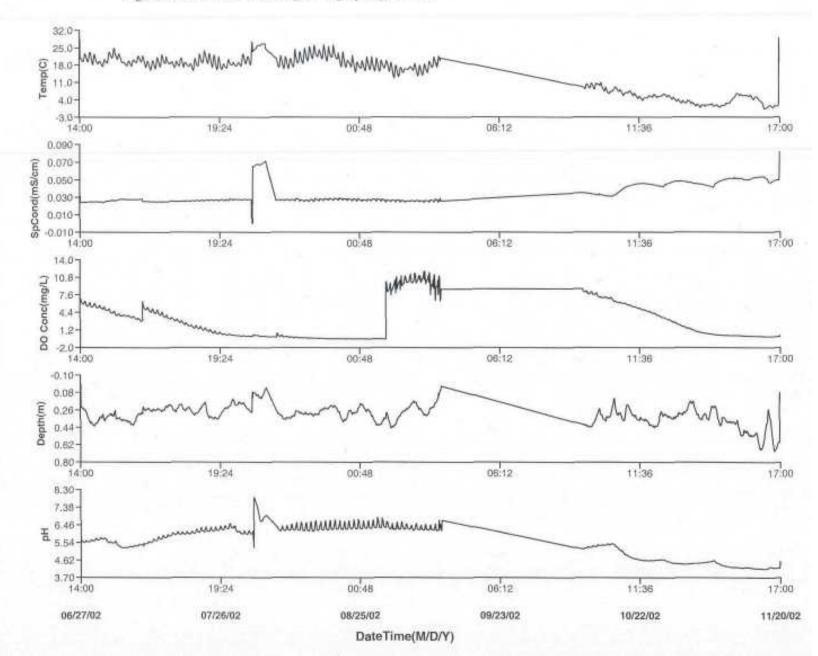


Figure 6. Data sonde recording for Big Springy Brook.

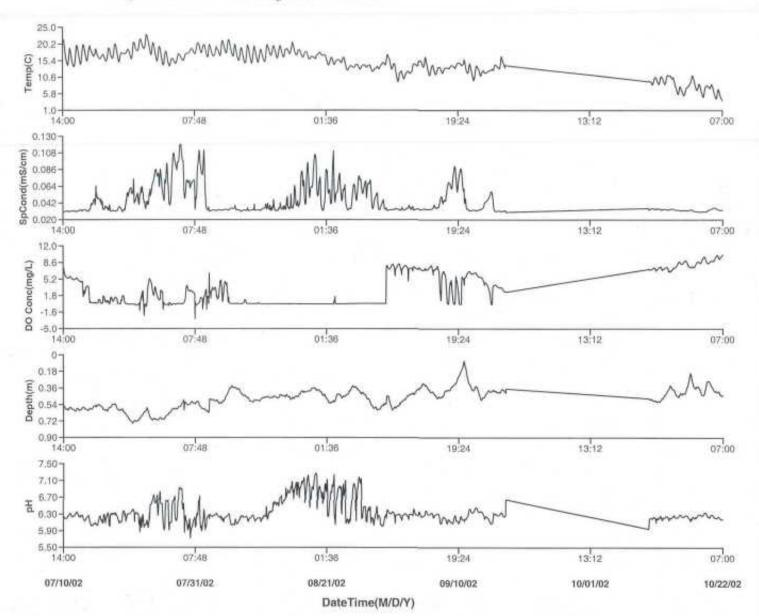


Figure 7. Data sonde recording for Sam Hill Brook.